Greene County GIS Office

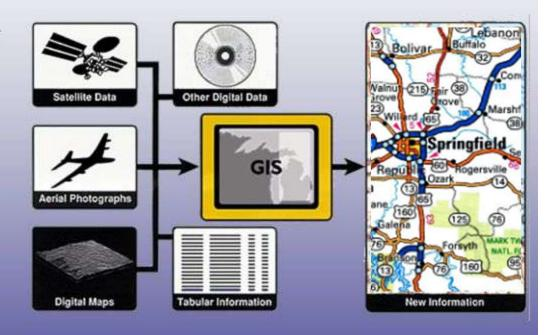
June 24, 2025

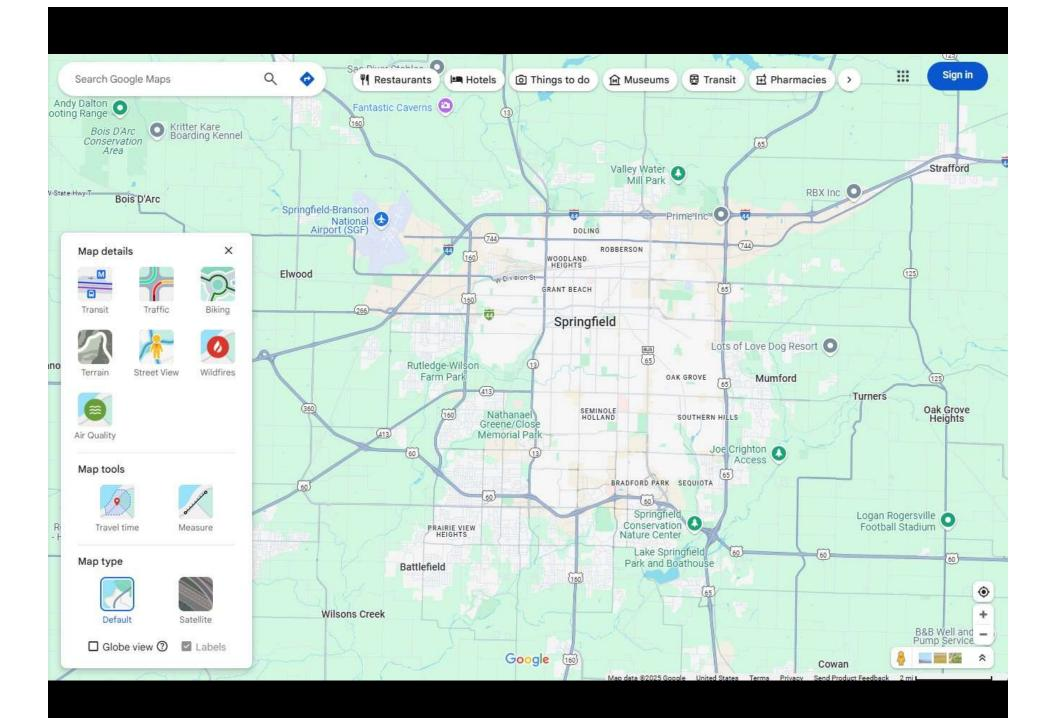


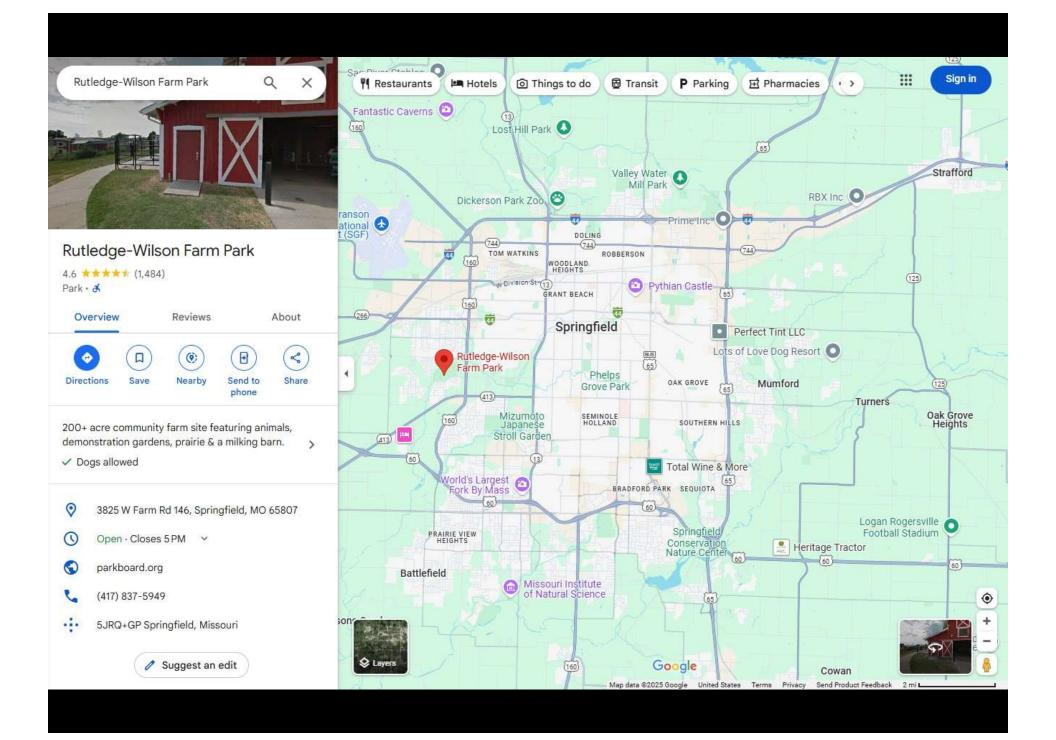
Geographic Information System

Maps + Information = GIS

A **GIS** is a collection of computer hardware, software, and geographic data for digitally capturing, managing, analyzing, and displaying all forms of geographically referenced information.







Tornado Warning

Valid Until 9:45 AM CDT Tuesday April 29, 2025

Threat Information



TORNADO

Radar Indicated



HAIL

Pea

Sized Possible

Potential Exposure



Population: 342,450

Schools: 88

Hospitals: 6

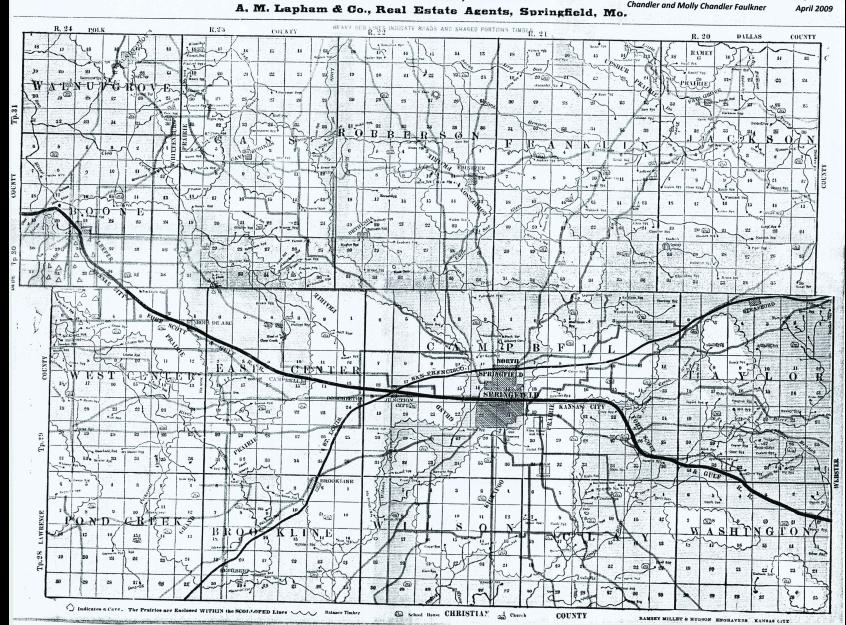


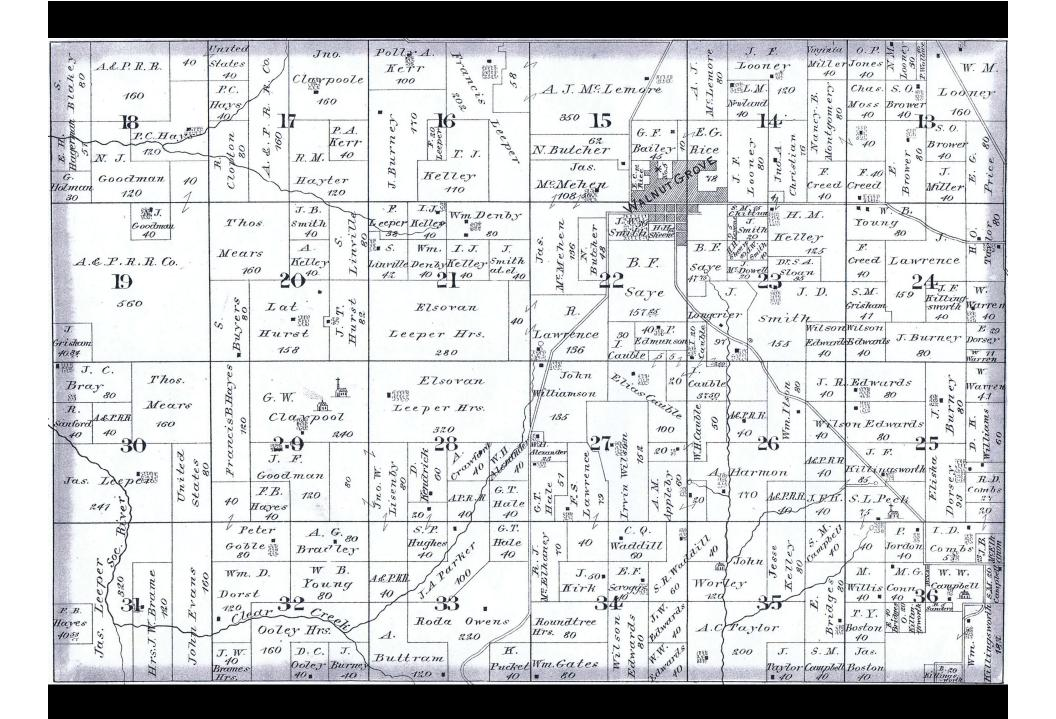


SECTIONAL MAP OF

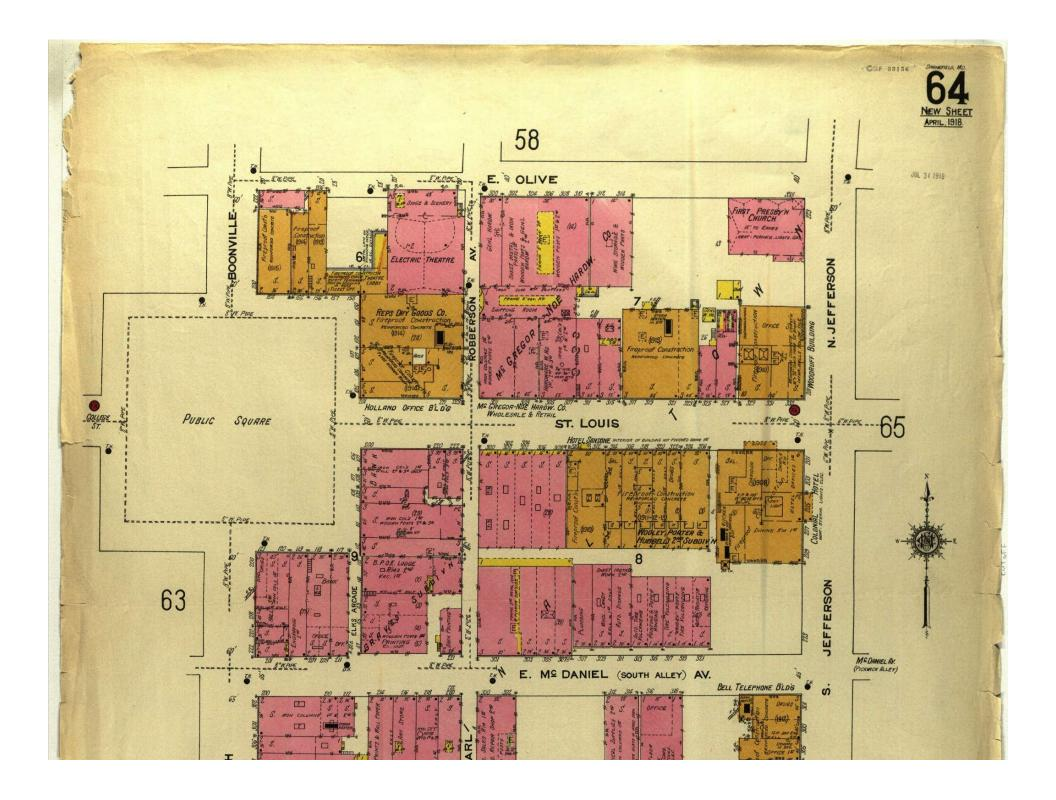
MISSOURI, 1881.

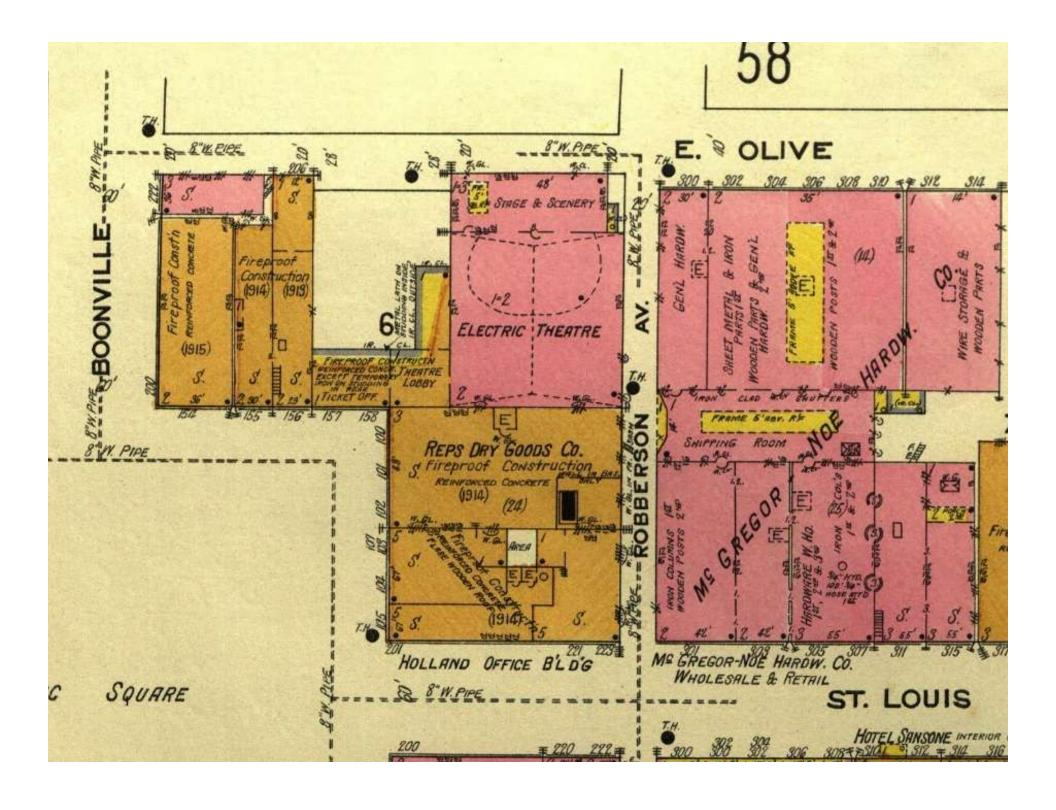
This map copy given to Greene County courtesy of Vera Price Chandler and Molly Chandler Faulkner April 2009

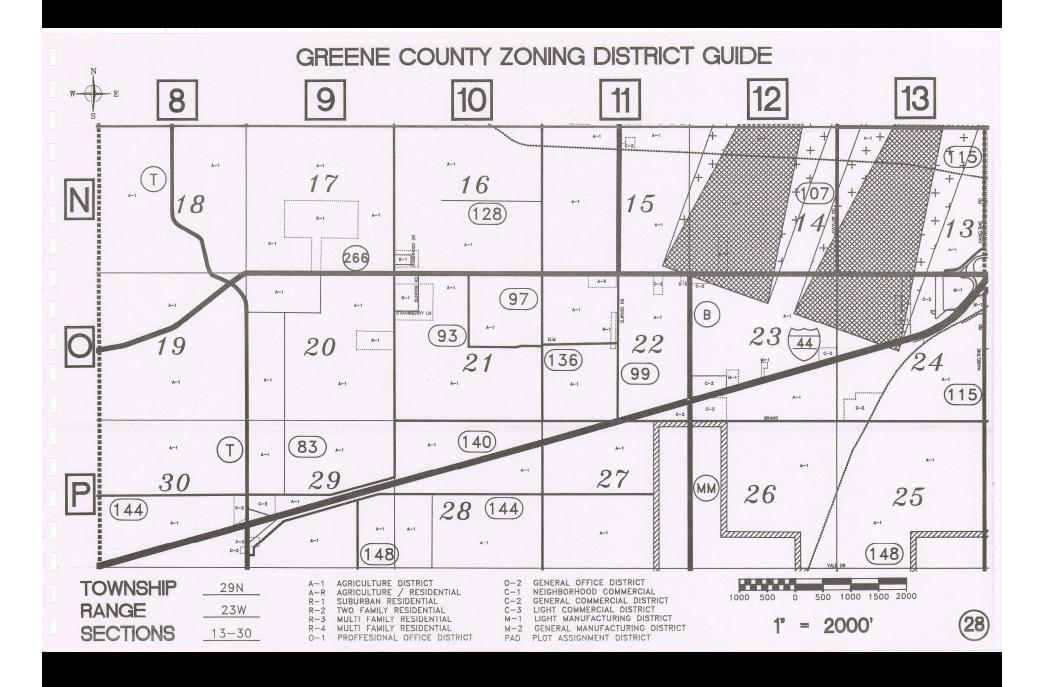


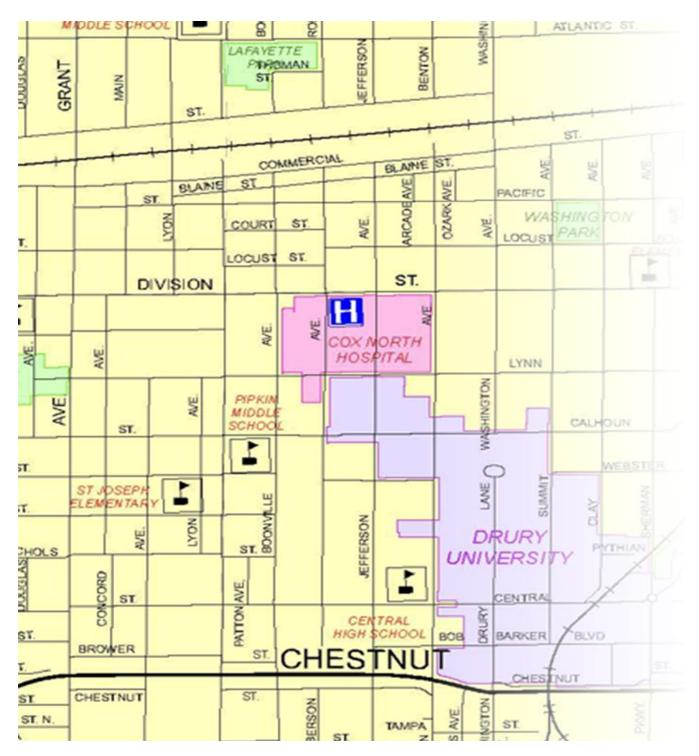


40 .R.R.Co. 9	Mears S.	Eat Lat	1 2	Elsovan Leeper Hrs. 280 80 80 80 I. J. J. J. Linville Denby Kelley Smit at.el 42 Elsovan 4 Leeper Hrs.
Thos. Mears 160 States 80	40	G. W. Clarpo J. F. Goodman F.B. 120 Hayes 40	07 240	Elsovan Leeper Hrs. 320 28 April 10











Unincorporated Building Permits

- Permit number
- Issue Date
- Permit type
- Parcel Number
- Address
- Driving Directions
- Subdivision Name
- Lot number



